

Mapping and Assessment of Ecosystems and their Services – MAES support to EU Biodiversity Policy

Anne Teller Senior Expert, European Commission DG Environment, Brussels



This workshop:

Biodiversity policy in the EU

Scientific support to the biodiversity policy (establishment of a science policy interface MAES)

Examples of research outputs for policy support

EU Biodiversity policy

EU Biodiversity Strategy

→ Halt the loss of biodiversity and ecosystem services in the EU and globally

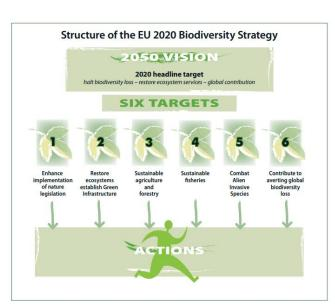
Target 2

→ Maintain ecosystem services and restore ecosystems

Action 5

→ Map and Assess Ecosystems and their Services (MAES) in the entire EU territory; economic valuation; develop natural capital accounts







MAES working streams

Member States

- Mapping and assessment at national scale
- Work is ongoing in many countries

MAES working group

- MAES reports provide guidance
- Thematic pilots to test the guidance

ENV Support contracts (MESEU/TRAIN/T2)

- Contracts DG ENV
- Guidance and training at MS level

ESMERALDA

- Horizon 2020
- Flexible approach to mapping and assessment

IPBES

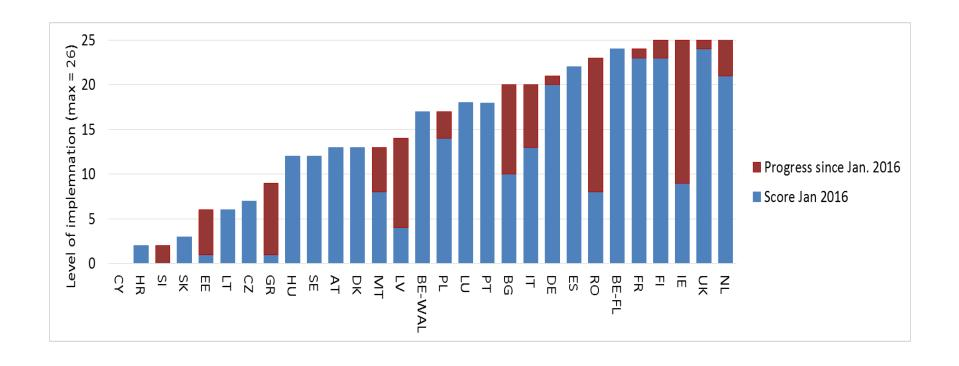
Regional assessments

KIP-INCA

- Integrated system of Natural Capital Accounts
- Depends heavily on MAES inputs



Successful implementation in EU Member States



Source: ESMERALDA project (<u>www.esmeralda-project.eu</u>); deliverable 2.2: Ecosystem service mapping and assessment gaps in EU member states and recommendations to overcome them; status update reported to the 11th MAES meeting of 8 March 2016; MS reports available on http://biodiversity.europa.eu/maes

European Commission

MAES working group oversees the implementation of Action 5

Research community H2020 projects www.esmeralda-project.eu

European Commission, European Environment Agency

Cities and regions
Stakeholders



EU Member States and other countries

TASKS of the Working group

- 1. Guidance for Member States
- 2. Common ecosystem assessment pilots
- 3. EU wide assessments




1. Guidance documents (MAES reports)


Conceptual framework and typologies


Indicators for ecosystem services Ecosystem condition assessment


Urban ecosystems


Indicators for ecosystem condition












http://biodiversity.europa.eu/maes



1. Guidance documents (ESMERALDA)

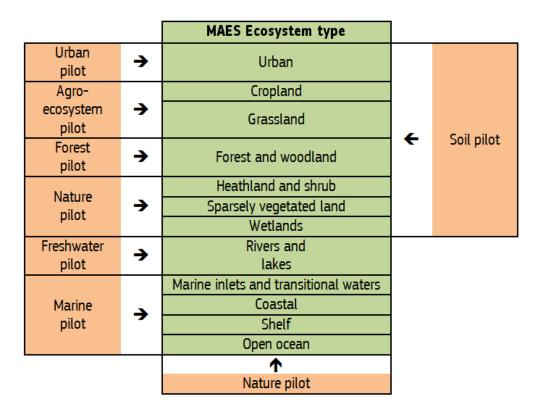


Theory and practice of mapping and quantifying ecosystem services

- Mapping techniques
- Different methods and approaches
- Scales, tiers
- Uncertainty
- Applications and case studies



2. Ecosystem assessment pilots

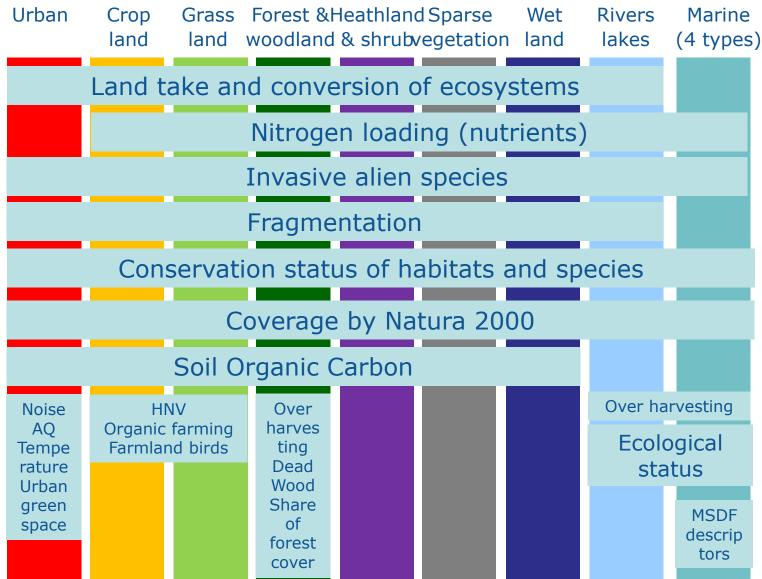


Organisation of the MAES work into **pilots** (pools of expertise) and **ecosystem types**



Key indicators







Links to other indicator frameworks and ensuring policy relevance

- → Streamlined with 19 specific (environmental) policies or existing indicator frameworks of the European Commission
 - → SEBI: Streamlined European Biodiversity Indicators
 - → AEI: Agri-Environment Indicators
 - → MSFD descriptors
 - → Sustainable development goals







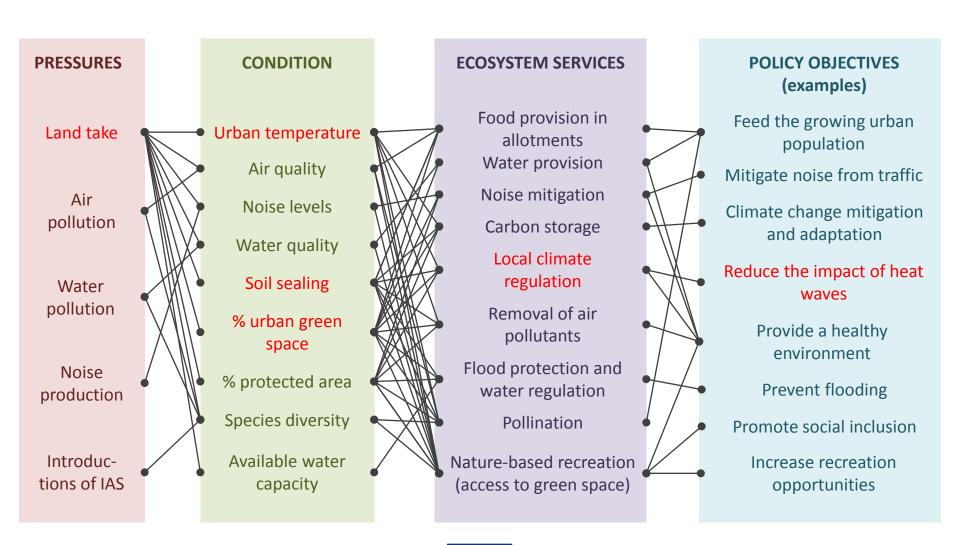




Policy narratives




Example: Urban ecosystems



Example: Urban pilot: testing the MAES framework with 10 cities

Key outcome 1: Cities are more likely to have a policy on green space if there is such a policy at higher governance level



European Commission

Key outcome 2. 17% of the Natura 2000 network falls inside Europe's functional urban areas.

Key outcome 3: Scientists and cities created jointly <u>a</u> <u>framework for assessing the condition and ecosystem</u> <u>services of urban green space</u>

EnRoute approach

Which policy questions

Available knowledge and innovative approaches

Upscaling options and validation in the policy process

EnRoute cities formulate key policy questions

EnRoute scientists map and assess indicators of urban green space and ecosystem services

Comparing outcomes between cities and across scales



3. EU wide ecosystem assessments

- EEA + JRC + ENV:
 Analysis of trends,
 causes, needs for
 policy and actions
- BISE as entry point for knowledge collected by MAES and updates by countries



JRC SCIENCE AND POLICY REPORT

Mapping and Assessment of Ecosystems and their Services

Trends in ecosystems and ecosystem services in the European Union between 2000 and 2010

Joachim Maes, Nina Fabrega, Grazia Zulian, Ana Barbosa, Pilar Vizcaino, Eva Ivits, Chiara Polce, Ine Vandecasteele, Inés Mari Rivero, Carlos Guerra, Carolina Perpiña Castillo, Sara Vallecillo, Claudia Baranzelli, Ricardo Barranco, Filipe Batista e Silva, Chris Jacobs-Crisoni, Marco Trombetti, Carlo Lavalle

2015



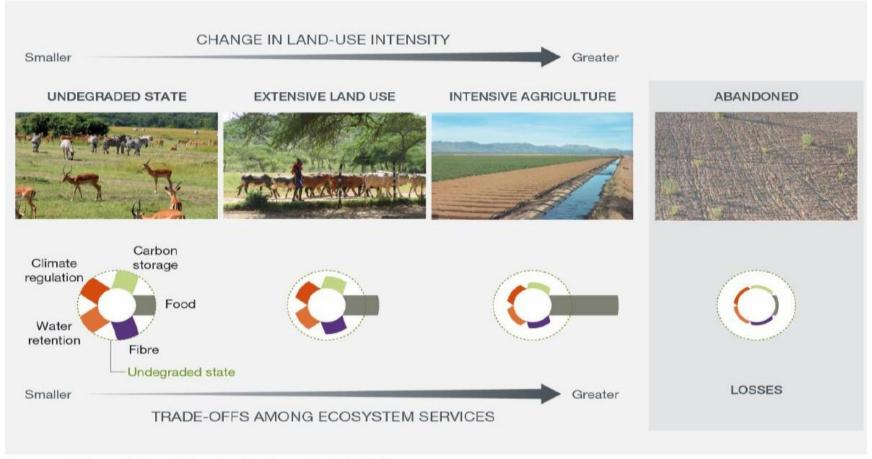




Policy uses

- Put different policy options/actions in an ecosystem perspective
- Assess how policy actions have an impact on ecosystem condition
- Assess the present situation; where to take action to enhance ecosystem condition and services (GI/restoration agenda)
- Link ecosystem based approaches to other policies (e.g. CAP)
- Provide a common framework for ecosystems under legally defined status definition and ecosystems not covered under legislation

Land use intensity and ecosystem services



Source: Adapted from Van der Esch et al. (2017).6





Conclusions

- Action 5 and MAES have been instrumental in generating, boosting, scaling up and harmonising mapping and assessment activities at national and regional scale
- Solid MAES community establishing across MS
- 2018-2019: ecosystem assessment / natural capital accounts



Next steps

- 2018: Testing the 'horizontal' framework (policy narratives) with case studies (e.g. pollinators)
 - Testing the 'vertical' framework (specific ecosystems and services) with indicators
- 2019: An integrated ecosystem assessment (including ecosystem services) to support post-2020 Biodiversity policy framework



Thanks for your attention!